

RICHARD C.RAMER Old and Rare Books 225 EAST 70TH STREET · SUITE 12F · NEW YORK, N.Y. 10021-5217 EMAIL recramer@livroraro.com · Website www.livroraro.com Telephones (212) 737 0222 and 737 0223 EAX (212) 288 4169

March 25, 2019

Special List 327 Cartography

Items marked with an asterisk (*) will be shipped from Lisbon.

SATISFACTION GUARANTEED: All items are understood to be on approval, and may be returned within a reasonable time for any reason whatsoever.

VISITORS BY APPOINTMENT







Special List 327 Cartography

Survey of the Azores, with Suggestions for Commercial Improvements

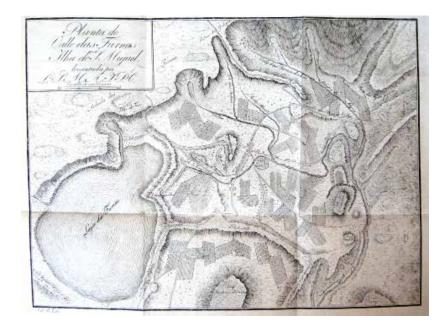
1. ALBUQUERQUE, Luís da Silva Mouzinho de, and Ignacio Pitta de Castro Menezes. *Observações sobre a Ilha de S. Miguel recolhidas pela commissão enviada á mesma ilha em Agosto de 1825, e regressada em Outubro do mesmo anno.* Lisbon: Na Impressão Regia, 1826. Large 4° (27 x 20.5 cm.), twentieth-century tan sheep (third quarter? very slight wear), smooth spine gilt, covers with double-ruled borders in blind, front cover with authors, title, and date in gilt, machine-marbled endleaves, top edges rouged, other edges uncut. Woodcut Portuguese royal arms on title page. Internally fresh, clean, and crisp. Overall in very good to fine condition. 43 pp., three large lithographic folding maps. \$800.00

FIRST EDITION. There exists a facsimile edition of 1989 published by the Câmara Municipal de Povoação, which appears to be of even greater rarity than the original. *Observações* includes a history of São Miguel since its discovery by the Portuguese in 1427, a survey of its secular and ecclesiastical divisions, and statistics on military, agriculture, education, trade, and property ownership. The list of necessary improvements (pp. 34-36) includes a larger bay and better roads. Valle das Furnas and its waters are considered on pp. 37-43.

The large folding lithographs include a military and hydrographic map of the Island of São Miguel (38.6 x 61 cm.); a plan of the Valle das Furnas on the same island (36 x 47.5 cm.); and a plan of the hot springs in the Valle das Furnas (36.7 x 45.8 cm.). The first was prepared by Lieutenant Colonel José Carlos de Figueiredo in 1824, while the two plans were prepared by the authors in 1825.

Mousinho de Albuquerque (1792-1846), became a colonel in the army engineering corps, Provador da Casa da Moeda (where he lectured on physics and chemistry), Governor of Madeira, Inspector of Public Works, deputy in various legislatures, and minister in several constitutional governments. An active proponent of the liberal cause, he died at Torres Vedras of a bullet wound in the Lutas da Patuleia. A member of the Academia Real das Sciencias de Lisboa, his textbook *Curso elementar de física e quínica* (5 volumes, Lisbon 1824) is said to be the first such complete work in Portuguese, while *Ideas sobre o estabelecimento da instrucção publica* (Paris 1823) was a comprehensive plan for university reform.

* Innocêncio V, 323. OCLC: 27968704 (University of Massachusetts-Dartmouth, Harvard Business School, Newberry Library, Washington University in St. Louis, Bibliothèque central du Museum national d'histoire naturelle, Bibliothèque interuniversitaire Sainte-Geneviève, Universitätsbibliothek Kassel); 458858015 (Bibliothèque nationale de France); 504308498 (British Library). Porbase locates seven copies: two in the Biblioteca Nacional de Portugal, three in the Instituto de Investigação Científica e Tropical, and one each in the Biblioteca João Paulo II-Universidade Católica Portuguesa, and the Biblioteca Central da Marinha. Copac repeats British Library only.



Item 1

Portuguese Strongholds in Africa

2. BANDEIRA, Bernardo de Sá Nogueira de Figueiredo Sá da, 1° Barão and later Marquês de. Faits et considérations relatives aux droits du Portugal sur les territoires de Molembo, de Cabinde, et d'Ambriz et autres lieux de la côte occidentale d'Afrique située entre le 5e degré 12 minutes et le 8e degré de latitude australe. Lisbon: Imprimerie Nationale, 1855. Large 8°, recent navy half calf, gilt spine with raised bands in six compartments, front printed wrapper bound in. Woodcut Portuguese royal arms on title page. Light browning. In very good condition. 71 pp., 5 folding lithographic maps and plans. \$650.00


First Edition in French of a work written to supplement the Visconde de Santarem's *Demonstração*. Two of the folding plans show Portuguese forts in Angola, one shows the provinces of Mosullo and Bombe (1790-1791), and one is a topographical map of Ambriz. This French edition has two more plates than the Portuguese edition: one showing the coast of Angola, another a plan of the Fort of Cabinda. The captions and legends, and in some cases the place names, are in French rather than Portuguese.

* Cf. Innocêncio I, 384: the Portuguese edition (same printer and year), calling for only 3 "plantas." NUC: DLC, InU, CtY, PHi. Porbase locates the work at Biblioteca Nacional de Portugal and Biblioteca João Paulo II-Universidade Católica Portuguesa (2 copies at each). Copac locates copies at British Library, Glasgow University, Manchester University, and Sheffield University.

3. BARBOSA, Antonio. *Novos subsídios para a história da ciência náutica portuguesa da época dos descobrimentos.* Lisbon: Sociedade Nacional de Tipografia, 1938 (1939 on front and rear wrappers and final leaf). 8°, original printed wrappers (small paper damage on front cover). Maps, diagrams and tables in text. Slight browning. A good to very good condition. 265 pp., (1 l.), 6 folding maps. \$80.00

FIRST and ONLY EDITION.

*4. CARVALHO, Joaquim Barradas de. La traduction espagnole du "De situ orbis" de Pomponius Mela par Maître Joan Faras et les notes marginales de Duarte Pacheco Pereira. Lisbon: Junta de Investigações do Ultramar, 1974. Centro de Estudos de Cartografia Antiga, 15, Secção de Lisboa. Folio (29 x 21.2 cm.), publisher's gilt-stamped boards with dust jacket. As new internally. Minor soiling and one small tear to dust jacket. Overall in very good condition. 248 pp., (11.), 8 ll. facsimiles printed on both sides, footnotes, ample bibliography, extensive analytical index. ISBN: none. \$75.00



Item 2

Nicely Produced Publication

*5. CASTRO, D. João de, possible author. *Charts of the Rutters of India of Dom João de Castro. Fascinile of the Manuscript 33 of the Library of the University of Coimbra. With an Introduction by Luís de Albuquerque.* Translated from the Portuguese by John Walker. Lisbon: INAPA, 1988. History of Culture Series, i.e. Colecção História da Cultura Portuguesa. Large folio (43.8 x 29.7 cm.), publisher's cloth, gilt, color plate tipped to front cover, in an illustrated cardboard slipcase. Slipcase slightly rubbed. Book as new. One of 500 copies in English. (2 ll.), 12 pp., (20 ll., including 34 pages reproducing the manuscript in full color). One of 500 copies. ISBN: none. \$55.00


First and Only Edition in English of *Tábuas dos roteiros da India de D. Joao de Castro*. Reproduces 29 of 31 charts from the original manuscript, most of which are hydrographic sketches, dealing with navigation between Goa and Suez. D. João de Castro was in the habit of noting while on board ship detailed observations of the configurations of bays and ports, perspectives of towns and populated areas, and views of the land as seen from the sea.

6. CEREZO MARTINEZ, Ricardo. La cartografía náutica española en los siglos XIV, XV y XVI. Madrid: Consejo Superior de Investigaciones Científicas, 1994. Folio (33 x 25 cm.), publisher's leatherette with illustrated dust jacket (minor wear). A few minor bumps and scratches to rear cover of dust jacket; otherwise "as new". xiv, 306 pp., (1 l.), errata slip laid in, many color illus. in text, 13 color plates [12 folding or double-page]. ISBN: 84-00-07400-9. \$125.00

FIRST and ONLY EDITION of this important survey of Spanish cartography during the Age of Discovery, with sections on Spanish portolan charts, the cartography of Columbus's voyages, the map of Juan de la Cosa, and the mapping of the Americas and the Pacific by Spanish explorers. The work includes many excellent color photographs of manuscript maps and portolan charts. Chapter XIV is on Magellan's circumnavigation; Chapters XVI-XVII are on subsequent exploration of the Pacific and the Pacific Rim.

***7.** *Códice Bastião Lopes (de autor anónimo).* Introduction by Luís de Albuquerque. Lisbon: Imprensa Nacional, 1987. 8°, publisher's black silk with color illustration tipped on to front cover. As new. xxii, 30 pp., (1 l.). One of 500 deluxe hardcover copies, numbered 001 to 500. Another 500 copies were printed, numbered 001 to 500 FM, for the Banco de Comércio e Indústria. There were also 2000 copies printed of an "edição normal", in soft cover. ISBN: none. \$60.00

FIRST and ONLY EDITION, special run. Color facsimile of this important sixteenthcentury navigational manuscript in the library of the Centro de Estudos de História e de Cartografia Antiga, Coimbra.



Item 2

By a Prominent Brazilian Author

8. CUNHA, Euclydes da. *Perú versus Bolivia.* Rio de Janeiro: Livr. Francisco Alves, 1907. 4°, modern mottled quarter sheep over marbled boards, spine with raised bands in five uneven compartments, gilt author and title in second and fourth compartments from head. Slight foxing; hole in margin of 5^2 . In good to very good condition. (1 1.), iii, (1), 3-201 pp., 2 folding maps. \$150.00

FIRST EDITION of this description of the border dispute between Peru and Bolivia, citing printed and cartographical sources from the mid-eighteenth century and the historical and political factors that have led the two nations to act as they do.

Cunha's masterpiece, *Os Sertões*, 1902, ranks as one of the major works of Brazilian literature.

* Not in René-Moreno. NUC: DLC, TxU, DLC-P4, NcU, MH, DCU-IA, NN.

*9. GARCIA, João Carlos, Angelo Cattaneo, and Daniel Estudante Protásio. *A história da cartografia na obra do 2º Visconde de Santarém. Exposição cartobibliográfica, 24 de Novembro de 2006 a 10 de Fevereiro de* 2007. Lisbon: Biblioteca Nacional, 2006. 8°, original illustrated wrappers. Maps and illustrations in text (some maps in color). As new. One of 500 copies. 105 pp., (3 ll.). ISBN: 972-565-414-5. \$25.00

FIRST and ONLY EDITION, LIMITED to 500 copies.



Handsome Thirty-Volume Work on the Natural and Civil History of Chile, With Two Volumes of Illustrations—Many Hand-Colored

10. GAY, Claudio. *Historia fisica y politica de Chile, segun documentos adquiridos en esta Republica durante doce años de residencia en ella 30* volumes. Paris: En la Imprenta de E. Thunot y C^a; text Paris: en casa del Autor and Chile: en el Museo de Historia Natural de Santiago, 1844-1871. Large 4° (37 x 29 cm.) and large 8°, text in contemporary quarter green morocco over marbled boards, atlas in contemporary half morocco; spines gilt, some rubbed, head and tail of a few volumes frayed. Hinge of volume II of atlas strengthened; spines of 2 atlas volumes and 4 volumes of text not quite uniform. Together 30 volumes (28 volumes text, in 8°, and 2 volumes atlas, in large 4°). Some foxing to text, very occasional marginal spotting to plates, tear in lower margin of one plate (affecting caption). A handsome set overall. Rubberstamps of former owner on all half-titles, and on titles of text volumes.

30 volumes.\$50,000.00

FIRST EDITION. Monumental account of the natural and civil history of Chile, with two volumes of beautiful illustrations, mostly hand-colored. Gay's work set the tone for all future historiographers of Chile with its meticulous examination of sources, including contemporary documents from the period immediately following the conquest.


The overall condition of this copy as well as the quality of the plates and coloring are far superior to most. In fact, many copies are without coloring altogether. In addition, this set has the complete text, which is unusual since the work was issued over a period of 27 years.

The two volumes of the atlas contain a total of 315 plates: one tinted lithographic frontispiece portrait; 20 engraved maps plus a folding cloth-backed map of Chile; two hand-colored plates of antiquities; 53 lithographic plates of views and costumes (12 are hand-finished colored, 41 are tinted); and 238 hand-colored engraved plates (103 botanical, 135 zoological).

The text is divided as follows: *Historia*, 8 volumes; *Documentos*, 2 volumes; *Agricultura*, 2 volumes; *Botánica*, 8 volumes; and *Zoología*, 8 volumes.

Gay, a French botanist, was commissioned in 1830 by the government of Chile to carry out a thorough scientific survey of the country and to produce a detailed description of its geography, geology and natural history. To accomplish this, Gay traveled from province to province for eleven years. In 1839 he was persuaded to add political history to the project, but only the section of the work covering the history of Chile up to the time of the discovery and conquest are his work. When he became too busy writing the volumes on natural history, the task of writing the political history was handed over to Francisco de Paula Noriega. The five volumes of history covering the discovery to 1810 are acknowledged to have flaws, but constitute the first reasonably complete picture of Chilean history written with modern historiographical methodology.

* Nissen, Zoology I, 1488 and Botanical 695. Palau 100869: "Es muy difícil reunir la obra completa." Sabin 26779. Zimmer p. 237. McNeil & Deas 85. Feliu Cruz, Historiografía colonial de Chile I, 49-55, 68-82, 334-54.



Item 10

11. HILMY, Prince Ibrahim. *The Literature of Egypt and the Soudan from the Earliest Times to the Year 1885 Inclusive. A Bibliography: Comprising Printed Books, Periodical Writings, and Papers of Learned Societies; Maps and Charts, Ancient Papyri, Manuscripts, Drawings etc.* 2 volumes in 1. Cambridge, Massachusetts: Maurizio Martino, (1993). Thick 8°, publisher's red buckram, spine gilt with black label. As new. vii, (1), 398 pp.; (11.), 459 pp. ISBN: none. 2 volumes in 1. \$80.00

Facsimile reprint, limited to 250 copies, of the original London, 1886-1888 edition indispensable for students of Egyptian archeology, history and the occult. Many entries include collations and detailed notes on contents and plates.

12. LIBRARY OF CONGRESS. Philip Lee Phillips, compiler. *A List of Geographical Atlases in the Library of Congress, with Bibliographical Notes. 4 volumes.* Collection of 9 volumes. Storrs-Mansfield, Connecticut: Maurizio Martino, [1995-. Thick 8°, publisher's green cloth. As new. xiii, 1208 pp.; (1 l.), 1209-1659 pp.; cxxxvii, 1030 pp.; clxiii, 639 pp.

Collection of 9 volumes. \$750.00

Facsimile reprint, strictly limited to 100 copies, of the original edition published Washington, 1909-1920. Indispensable bibliographical guide to 5,324 manuscript and printed atlases, arranged chronologically within geographic divisions. With full collations, lists of maps included, copious annotations, and full indexes of authors, cartographers, engravers, and geographic subjects.

Phillips' work was continued by Le Gear, who brought the number of entries up to 18,435. Volume VIII contains indexes by area, subject, map author, engraver, lithographer, publisher and atlas titles with distinctive words; volume IX is a comprehensive author list. These five volumes originally appeared in Washington, 1958-1992; the facsimile reprint is limited to 150 copies.

BOUND WITH:

LeGEAR, Clara Egli, compiler. *A List of Geographical Atlases in the Library of Congress.* Staten Island, New York: Maurizio Martino, n.d. 5 volumes. Large, thick 8°, publisher's green cloth uniform with the Phillips set. xlvii pp., (1 blank l.), 666 pp.; lxxii pp., (1 blank l.), 681 pp.; cxxx pp., (1 blank l.), 708 pp.; v, 190 pp.; xvi pp., (1 blank l.), 290 pp.

Special Issue in Publisher's Leather Binding

***13**. *Livro de Lisuarte de Abreu*. Lisbon: Comissão Nacional para as Comemorações dos Descobrimentos Portugueses, 1992. Folio (30.5 x 21.3 cm.), publisher's tan sheep, spine with raised bands in five compartments, decorated in blind, crimson leather lettering piece in second compartment from head, gilt short-title and date, covers also decorated in blind, pictorial endleaves. Profusely illustrated in color. As new. 55 pp., (1), 19, 92, 1 blank, (1) ll. ISBN: none. \$600.00

FIRST and ONLY EDITION, one of a small but unspecified number of special copies in a publisher's leather binding. Magnificently produced full-color facsimile of the original manuscript in the Pierpont Morgan Library. Besides much other data, it includes an illustrated relation of the India fleets, from that of Vasco da Gama (1497-1499) until the voyage of D. Jorge de Sousa (1563). Only two manuscripts with this sort of illustration are known to exist: the other one, the "Livro das Armadas" in the Academia de Ciências, Lisbon, covers the period 1497 to 1567, but lacks the fleet of 1517.

The Morgan manuscript consists, effectively, of three parts. Part I contains a group of texts, copied no doubt by order of Lisuarte de Abreu, including a diary of the voyage of the nau *Rainha* from Lisbon to Goa in the fleet commanded by D. Constantino de Bragança in 1558. D. Constantino paused for 18 days in Mozambique, during which time he sent a messenger-ship to Sofala, mainly to obtain information about Turkish movements. Lisuarte de Abreu was a member of this mission. In the same part of the manuscript is another description of the same voyage, this time in the form of a "relation." There are also copies of various letters and documents of the period.

Part II is a list of the governors and viceroys of India to 1558, with unusually bold and striking full-page color portraits of these officials.

Part III, perhaps the best-known part, contains color representations of the ships that made up the various fleets, with the names of the captains in almost every case. There are also illustrations of naval battles. This part of the manuscript was made by order of the governor Jorge Cabral, in 1550, but the illustrator continued his work up to the 1563 fleet, and included naval engagements, especially those led by D. Fernando de Monroy and D. Diogo de Noronha against Turkish galleys. Several of the fleets stopped in Brazil on the outward voyage, beginning with that of Pedro Alvares Cabral in 1500, making this a crucial document for the early history of that country.

The late Professor Luís de Albuquerque provided an introduction (pp. 11-31), which is followed by Maria Luísa Esteves' transcription of the text (pp. 33-55).

14. Livro de Lisuarte de Abreu. Lisbon: Comissão Nacional para asComemorações dos Descobrimentos Portugueses, 1992. Folio (30.5x 21.3 cm.), publisher's leatherette, spine and front cover gilt. Pro-fusely illustrated in color. As new. 55 pp., (1), 19, 92, 1 blank, (1) ll.ISBN: none.\$350.00

FIRST and ONLY EDITION. Magnificently produced full-color facsimile of the original manuscript in the Pierpont Morgan Library. Besides much other data, it includes an illustrated relation of the India fleets, from that of Vasco da Gama (1497-1499) until the voyage of D. Jorge de Sousa (1563). Only two manuscripts with this sort of illustration are known to exist: the other one, the "Livro das Armadas" in the Academia de Ciências, Lisbon, covers the period 1497 to 1567, but lacks the fleet of 1517.

The Morgan manuscript consists, effectively, of three parts. Part I contains a group of texts, copied no doubt by order of Lisuarte de Abreu, including a diary of the voyage of the nau *Rainha* from Lisbon to Goa in the fleet commanded by D. Constantino de Bragança

in 1558. D. Constantino paused for 18 days in Mozambique, during which time he sent a messenger-ship to Sofala, mainly to obtain information about Turkish movements. Lisuarte de Abreu was a member of this mission. In the same part of the manuscript is another description of the same voyage, this time in the form of a "relation." There are also copies of various letters and documents of the period.

Part II is a list of the governors and viceroys of India to 1558, with unusually bold and striking full-page color portraits of these officials.

Part III, perhaps the best-known part, contains color representations of the ships that made up the various fleets, with the names of the captains in almost every case. There are also illustrations of naval battles. This part of the manuscript was made by order of the governor Jorge Cabral, in 1550, but the illustrator continued his work up to the 1563 fleet, and included naval engagements, especially those led by D. Fernando de Monroy and D. Diogo de Noronha against Turkish galleys. Several of the fleets stopped in Brazil on the outward voyage, beginning with that of Pedro Alvares Cabral in 1500, making this a crucial document for the early history of that country.

The late Professor Luís de Albuquerque provided an introduction (pp. 11-31), which is followed by Maria Luísa Esteves' transcription of the text (pp. 33-55).

15. [MAP]. *Carta corografica do Reino do Algarve, que faz parte da corografia do mesmo Reino. Publicada por J.B. da Silva Lopes.* Lisbon: Na Off. Lith. de M[anu]el Luiz da Costa; vende-se nas Lojas de Bertrand, e Rey aos Martyres, e nas da Viuva de João Henriques, Marques, e Lemos, 1842. 58.5 x 94 cm., folded to large 8° size., backed with beige cloth. Lithograph. Light dampstains and foxing. Overall in good to very good condition. \$200.00

J.A. de Abreu, lithographer.


* OCLC: 883953472 (Bayerische Staatsbibliothek: gives demensions as 78 x 42 cm.). Porbase locates only one copy, at the Biblioteca Nacional de Portugal. Not located in Copac.

16. [MARSEILLE]. *Plan topographique de la ville de Marseille et d'une partie de son territoire ... jusqu'à l'année 1836, definé et rectifié par Jh. Tarry, et lithographié par Hre. Thibout.* Estellon: Editeur-proprietaire, ca. 1836. 8°, contemporary paper slipcase (rubbed) with red leather lettering piece on spine, gilt; original printed paper label with typographical border on front. Backed with brown cloth torn along most folds, but without loss of any part of map. Map in very good condition, but needs rebacking. 16 segments, each 17.5 x 11 cm. \$200.00

Detailed street plans and buildings, plus topography.

* Not located in NUC. OCLC: 556543751 (British Library); 494716116 (Bibliothèque nationale de France).

SPECIAL LIST 327



Item 13

*17. MEDINA, Pedro de. *Regimiento de navegación compuesto por el maestro Pedro de Medina* (1563), *ahora nuevamento publicado por el Instituto de España e edición facsímile*. Introduction by Julio F. Guillén. Madrid: Instituto de España, 1964. Large 8°, original printed wrappers. Uncut and unopened. Very minor soiling to front wrapper. Internally very fine. Overall in very good to fine condition. (2 blank ll.), 156 pp., (1 l. colophon, 1 blank l.). Tables and illustrations in text. One of 1,000 copies. \$100.00

Facsimile edition, with a new introduction, of what is usually counted as the second edition of an important manual on navigation, originally published in Seville, 1552. The 1563 edition is so changed as to be in reality a completely new work. The author speaks of it in the dedication as a separate work, stating that he wrote first the Arte de navegar (Valladolid, 1545), then the Regimiento of 1552, and finally this work, because men were sailing more frequently and needed to know "los casos de peligros que navigando les pueden suceder." These dangers Medina set forth in the "Segunda parte," ff. 57r-77r, which comprises about a quarter of the book and did not appear earlier. Its twenty "Avisos a los navegantes" cover such matters as how to avoid erroneous readings on navigational instruments, what to do if the ship sinks, and how to determine if it is safe to disembark. Medina had sailed in the West Indies, and his handbooks on navigation were indispensable for others who travelled there. This is an extremely attractive volume typographically, and an interesting and important example of illustration and decoration in an early Spanish scientific treatise. The map in this work is the same as the one that appeared in the Arte de navegar (cf. Lyell's fig. 169). The Regimiento of 1552 had a slightly modified map, showing South America as far south as the Strait of Magellan.

Medina (1493-1567), a native of Seville, was one of the most eminent mathematicians and cosmographers of his day as well as an experienced pilot. His works were translated into French, Italian and Dutch, and served as textbooks throughout Europe.

* For the original edition, see: Palau 159667. Medina, *BHA* 192. Alden & Landis 563/14. Borba de Moraes (1983) I, 549 note. Escudero 614. Gallardo 2980. Picatoste 466. Antonio II, 215. Fernandez Navarrete, *Biblioteca maritima española* II, 584. *HSA* p. 346. Maggs, *Seventy-Five Spanish Books* 55. Salvá 3786: noting that D. Rafael Pardo, who did a critical study of this work, had seen only the Salvá copy, but had seen 6 copies of the *Arte de navegar*. Heredia 543. Cf. Stillwell 869 and Lyell, *Early Book Illustration in Spain* pp. 212-6 (on the 1545 *Arte*). OCLC: 601366402 (Universitätsbibliothek Basel).

18. MORGAN, Kenneth, ed. *Australia Circumnavigated: The Voyage of Matthew Flinders in HMS* Investigator, *1801-1803.* 2 volumes. London: Ashgate, for The Hakluyt Society, 2015. Hakluyt Society, Third Series, volumes 28-29. Large 8°, publisher's gilt-stamped cloth with dust jackets. As new. Color frontispiece portrait, xxiv, 416 pp., 4 color plates; xiv, 560 pp.. (1 blank 1.), 4 color plates. Both volumes extensively annotated, with maps, other illustrations, and tables in text. Volume II with 3 appendices, ample bibliography, and analytical index. ISBN: 978-1-908145-09-3 (volume I); 978-1-908145-10-9 (volume II); 978-1-908145-11-6 (the two volume set); ISSN: 0072-9396. 2 volumes. \$150.00

FIRST and ONLY EDITION thus, bringing together for the first time Matthew Flinders' *Investigator* journals and his *Memoir*, which he wrote to accompany his journals

and charts. These are among the most important primary texts in Australian maritime history and European voyaging in the Pacific. The editor's valuable introductions occupy volume I, pp. 1-96.

Captain Matthew Flinders, RN (16 March 1774-19 July 1814), a distinguished English navigator and cartographer, was the first to circumnavigate Australia and identify it as a continent. This was his third and most important voyage to the Southern Oceans. He did not live to see the publication of his widely praised book and atlas, *A Voyage to Terra Australis*, which appeared a few days after his death.

19. MOURA, Carlos Francisco. *Roteiros do Japão — 1. O primeiro roteiro de Nagasáqui. IV.* Centenário do Porto de Nagasaqui, 1970. [Lower wrapper] Évora: Comp. e Imp. Gráfica Eborense, 1968. Large 8°, original illustrated wrappers (light soiling). In very good condition. 40 pp., 3 ll. with black-and-white photos on both sides. \$50.00

Deals particularly with the bibliographical problems raised by the *Roteiro de Portugal pera a India* by Vicente Rodrigues, second edition. The plates contain photographic reproductions of maps and title pages.

* Not in Kyoto *Nipponalia*. OCLC: 51241333 (University of California-Berkeley, National Library of Australia, Waseda University); 68954860 (Radboud Universiteit Nijmegen). Porbase locates 1 copy each at the Biblioteca Nacional de Portugal, the Biblioteca Municipal Penafiel, and the Universidade de Coimbra-Biblioteca Geral. Not located in Copac, which has a similar work by Moura on the Códice Cadaval.

20. [MOZAMBIQUE]. *A Ilha de Moçambique em perigo de desaparecimento. Uma perspectiva histórica, um olhar para o futuro.* Lisbon: Fundação Calouste Gulbenkian, 1983. 4° (20.5 x 20.5 cm.), original plain wrappers with dust jacket (a few nicks to jacket). Very good condition overall; aside from the dust jacket, fine. 77, (1) pp., (34 Il.), profusely illustrated with color and black-and-white photographs, reproductions of maps, etc. Resumes in French and English. ISBN: none. \$40.00

FIRST and ONLY EDITION. Catalogue for an exhibition of the same title held at the Fundação Calouste Gulbenkian, Lisbon.

Reports on Diseases, Agriculture, Lighthouses, Lake Nyassa, and More

21. [MOZAMBIQUE]. *Relatorios e informações. Annexo ao Boletim Official. Anno de 1908.* Lourenço Marques: Imprensa Nacional, 1908. Large 8°, contemporary dark green quarter sheep over marbled boards (some wear and repairs to spine), smooth spine, gilt-lettered. Partly unopened. Traces of wrappers and marginal repair on title page. Paper flaws in margin of pp. 281-4, not affecting text. In very good condition. Early ink signature on title-page (illegible). 499, ii pp., (1 l. errata), 4 very large folding maps. \$300.00

FIRST and ONLY EDITION of this collection of reports by civilian administrators in Mozambique, dealing with produce, disease, navigation, and relations with neighboring areas. Included are reports on German possessions in Africa and the Pacific; cotton and rubber; lighthouses (with detailed descriptions of sites and type of lights); mosquitos, flies, and the diseases they carry; the plague, beri-beri and scurvy; the port of Durban (South Africa); geography of the Lake Nyassa area and origin of the Inharrime River; the hut tax; and prohibition of the manufacture of alcohol by the indigenous population and the effect of such prohibition on indigenous emigration.

The folding maps show proposed lighthouses on the coast, soundings in the Baixo de Pinda and in the Limpopo River, and isogonic lines in the bay of Lourenço Marques. First in a series published from 1908 to 1911 and sporadically thereafter.

In the wake of the Berlin Conference of 1884-85 and the humiliating British Ultimatum of 1890, the Portuguese became intent on making their presence felt within Angola and Mozambique by assigning civilian administrators, encouraging trade and industry, and sending expeditions into the unexplored areas far from the coast. Reports such as these (reprinted from the *Boletim oficial*) provide valuable sociological and ethnographic information on the state of the Portuguese colonies following the Scramble for Africa.

* OCLC: 237486772 (University of Florida). Porbase lists a copy at the Universidade Católica Portuguesa, with only 451 pp. and an unspecified number of folding maps.

*22. NOWELL, Charles E. *The Rose-Colored Map. Portugal's Attempt to Build an African Empire from the Atlantic to the Indian Ocean*. Lisbon: Junta de Investigações Científicas do Ultramar, 1982. Estudos de Cartografia Antiga, 21. Folio (28.7 x 21.3 cm.), publisher's boards with dust jacket. As new. xvi, 273 pp., (1 l.), illustrations, 3 folding maps. ISBN: none. \$85.00

FIRST and ONLY EDITION of this interesting and important work.

23. OBREGON, Mauricio. *The Columbus Papers. The Barcelona Letter of* 1493, *the Landfall Controversy, and the Indian Guides ... A Facsimile Edition of the Unique Copy in New York Public Library, with a New English Translation by Lucia Graves.* New York: Macmillan Publishing, 1991. Oblong folio (29.5 x 32 cm.), quarter burgundy leatherette in cloth slipcase with large illustrated publisher's "belt" (slightly dusty). Text in two columns. In very good to fine condition. (4 ll.), 85 pp., illustrations in color and black and white. ISBN: 0-02-591045-0. \$20.00

Facsimile edition of the unique copy of the Barcelona Letter of 1493 in the New York Public Library; with a new translation by Lucia Graves. Text expanded from the luxurious 1987 NYW Publishing edition.

24. [PAZ-SOLDAN, M.(ariano) Felipe]. El Ministro de Estado en el Despacho de Gobierno y Obras Publicas.... El año de 1845, estando en Trujillo, formé el mapa general del Perú [Lima?]: n.pr., dated 17 December 1860. Folio (29.5 x 21 cm.), disbound with traces of wrappers. Caption title. Some soiling in margins and on final blank page. Three stab-holes from an old binding. In near-good condition. (2 ll.). "XLVIII" on final line of first page. \$150.00

FIRST and ONLY EDITION. Signed in print at the end. Paz-Soldan had been commissioned to update the map of Peru, which had not been done systematically since 1845. He gives his sources, with particular attention to the country's borders with Ecuador and Bolivia.

Mariano Felipe Paz Soldan (Arequipa, 1821-Lima, 1886), a Peruvian historian and geographer, also served as minister of Foreign Relations in 1867 and as minister of Justice and Instruction in 1869-1870. He published the great *Atlas geográfico del Perú* in Paris, 1865. From 1868-1874, he published his three-volume *Historia del Perú* independiente, covering the period 1819 to 1827. His great geographical dictionary of Peru, *Diccionário geográfico estadistico del Perú* was published in Lima, 1877. Paz Soldan fled to Buenos Aires during the Chilean war.

* Not in Palau, who lists many other works by the author. OCLC: Not located in OCLC, which cites other works by the author. Not located in Copac. Not located in KVK (51 databases searched).

Includes a Plate Illustrating a Forest Fire in Brazil

25. POEPPIG, Eduard Friedrich. *Malerischer Atlas und beschreibende Darstellungen aus dem Gebiete der Erdfunde* Leipzig: Hartleben's Verlags Expedition, 1838. 8°, marbled paper boards (front joint gone, small defects at head and foot of spine), gilt-lettered navy label. Fraktur type. Some foxing. In good condition. vi, 304, iv pp., plus 18 plates. \$800.00

FIRST EDITION. The 18 plates in this volume, which did not appear in any of Poeppig's other works, include a forest fire in Brazil, a trip up the Marañón River, and the Cathedral of Lima. Subjects of the chapters include Matanzas (Cuba), Crete, Kurdistan, Baalbec, Antioch, Natal, the Cape of Good Hope, Damascus, Circassia, Peru, Lebanon, and Oman.

Eduard Friedrich Poeppig (1798-1868), German botanist, zoologist and explorer, was sent by the University of Leipzig to gather botanical specimens in North and South America. He spent considerable time in Cuba (1823-24), Pennsylvania (1824-26), and Chile, Peru, and Brazil (1826-1832). His visit to Chile, Peru, and then down the Amazon by raft and canoe to Pará was described in *Reise in Chile, Peru unde auf dem Amazonenstrome während der Jahre 1827-1832*, printed in Leipzig, 1835 but not distributed until 1856. Although Poeppig lost some of his scientific data on the trip down the Amazon, he described over 4,000 plant species. Borba comments that "The account of his expedition and the botanical surveys he published are comparable to the work of Humboldt." The plant genus Poeppigia is named after him, as are the Silvery Wooly Monkey (*Lagothrix poeppigii*) and the orchid Campylocentrum poeppigii (Rchb. f.) Rolfe.

* Not in Borba de Moraes (1983); cf. II, 681 for other works. Not in Bosch. Not in Sabin. Not located in *NUC*.



Item 25

*26. [RESENDE, Maria Teresa]. *Cartografia impressa dos séculos XVI e XVII: imagens de Portugal e ilhas atlânticas, exposição*. Porto: Comissão Municipal Infante 94, and Lisbon: CNCDP, 1994. Folio (29.8 x 23 cm.), original illustrated wrappers. As new. 146 pp., profusely illustrated, mostly in color. ISBN: 972-9147-11-6. \$65.00

FIRST and ONLY EDITION of this interesting exhibition catalogue.

27. RICE, Howard C., and Anne S.K. Brown, editors and translators.

The American Campaigns of Rochambeau's Army 1780, 1781, 1782, 1783. 2 volumes. Princeton: Princeton University Press, and Providence: Brown University Press, 1972. Large 4° (30.5 x 25.5 cm.), publisher's cloth with dust jacket, in slipcase. Text in 1, 2, or 3 columns. In very good to fine condition. xxviii, 351 pp.; v, (1), 362 pp., with illustrations in color and black and white, including many maps, some folding. ISBN: 0691046107. 2 volumes. \$250.00

FIRST and ONLY EDITION. Volume I includes the journals of Clermont-Crèvecoeur, Verger, and Berthier. Volume II is titled Itineraries and Maps and Views.

Includes Regulations for the Todos-os-Santos Hospital in Lisbon

*28. SALGADO, Abílio José and Anastásia Mestrinho Salgado, eds. Registros dos reinados de D. João II e de D. Manuel I (edição fac-similada). Introdução, transcrição, glossário, notas e índice remissivo por ... com prefácio do Prof. Doutor Jorge Borges de Macedo. Lisbon: n. pr., 1996. Folio (29.8 x 21.1 cm.), original illustrated wrappers. As new. 31 pp., (1, 3), 160, (1) Il., pp. [357-] 567. One of 1,000 copies. ISBN: 972-96950-0-8. \$95.00

FIRST and ONLY EDITION. At the time this facsimile edition went to press, the original codex was said to be in the process of being moved from the Arquivo Histórico dos Hospitais Civis de Lisboa to the Archivo Nacional da Torre do Tombo. Perhaps the most significant of the series of documents is the "Regimento do Hospital de Todos-os-Santos".

*29. SANTANA, Francisco, ed. Lisboa na 2.ª metade do séc. XVIII (plantas e descrições das suas freguesias). Lisbon: Câmara Municipal; printed by E.N.P. — Anuário Comercial de Portugal, n.d., ca. 1980? Oblong folio (21.1 x 29.7 cm.), original printed wrappers (some fading to spine, slight soiling to front cover). Internally as new; overall in very good condition. 199, (1) pp., 37 full page maps and plans of Lisbon *freguesias* in text, extensive index. ISBN: none. \$40.00

FIRST and ONLY EDITION.

* OCLC: 491536907 (Fondation nationale des sciences politiques, Université Michel de Montaigne—Bordeaux 3). Porbase locates two copies: one in the Rede de Bibliotecas Municipais de Cascais, the other in the Museu Francisco T. P. Júnior-Biblioteca D. Fernando Almeida. Not located in Copac. KVK (44 databases searched) locates only the Porbase copies. Not located in Hollis.

30. [SANTAREM, Manuel Francisco de Barros e Sousa de Mesquita de Macedo Leitão e Carvalhosa, 2º Visconde de.] Jean-Pierre Aillaud. *Notice sur l'état actuel de la publication de l'Atlas de M. de Vte. de Santarem* Paris: Imprimerie Maulde et Renou, 1846. 8°, recent antique calf, spine gilt with raised bands in 6 compartments, red morocco lettering piece in second compartment from head, gilt letter, marbled endleaves, top edge rouged. Slightly browned, a few small stains. 56 pp. \$200.00

FIRST and ONLY EDITION.

* *NUC*: MH.

*31. TEIXEIRA, Luís, School of. Coastal Charts of the Americas and West Africa from the School of Luís Teixeira, Circa 1585. New York: Hispanic Society of America, 1992. The Calouste Gulbenkian Foundation Facsimile Series, 1. Oblong folio (31 x 48 cm.), publisher's printed portfolio. As new. 16 color plates and profusely illustrated 32-page text booklet. ISBN: 87535-146-8. \$25.00

FIRST and ONLY EDITION of the first of an important new facsimile series of illuminated Portuguese manuscripts in the Hispanic Society of America. Printed here in fine full-size, color facsimile are 15 manuscript charts from Atlas K3 in the Hispanic Society collections. The charts, attributed to the school of the Portuguese cartographer Luís Teixeira, depict in great detail the coastlines of western Africa and the Americas. An accompanying booklet includes two lengthy essays: one by Sandra Sider on Atlas K3 and the School of Luís Teixeira, and another by Daniel Boorstin (reprinted from his *The Discoverers*) on Portugal's fifteenth-century maritime explorers.



Item 32

Tokyo in the "Good Old Days"

***32. [TOKYO].** *Plan of Tokyo, 1859. Cartographer: Ranzan Takei.* [Tokyo?]: Okada-ya Kashichi; bookseller Izumoji Manjiro, 1859. Some short tears along foldlines. From the collection of Carreiro de Freitas, Portuguese ambassador to Japan. 122 x 132 cm. tinted woodblock. \$5,000.00

A section in the lower right-hand corner lists events taking place in Tokyo in 1859. The original of this map was printed in 1696; revised versions were printed in 1822, 1843 and 1859.

* Beans, *A List of Japanese Maps of the Tokugawa Era* I, 39. Not located in the David Rumsey Map Collection.

33. TORRES LANZAS, Pedro. *Relación descriptiva de los mapas, planos &*, [sic] *de México y Floridas existentes en el Archivo General de Indias por ... Jefe de dicho Archivo.* 2 volumes in 1. Mansfield Centre, Connecticut: Maurizio Martino, [1997]. 8°, beige publisher's cloth, gilt-stamped red label. As new. One of 100 copies. [8], 223 pp.; 200 pp., (1 l.). ISBN: 1-57898-014-3. 2 volumes in 1. \$65.00

Limited edition facsimile reprint of the Seville, 1900 edition. The 516 maps range from 1519 to 1823. At the end are indexes by author and by geographical place name. Texas, New Mexico, and Arizona figure significantly.

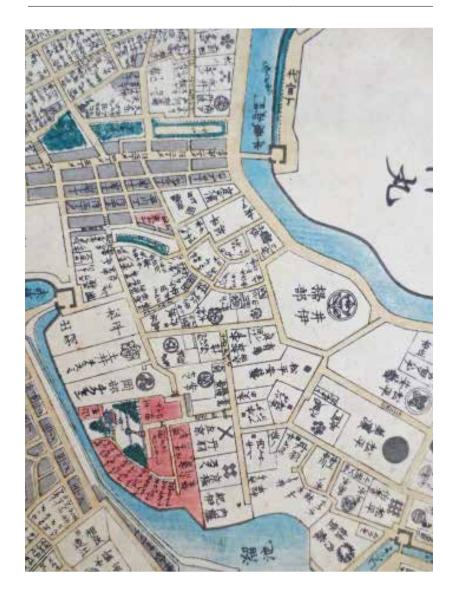
34. WAGEMANN, Ernst [Friedrich]. *A colonização alemã no Espírito Santo. Tradução de Reginaldo Sant'Ana* Rio de Janeiro: Serviço Gráfico do Instituto Brasileiro de Geografia e Estatística, 1949. Separata dos n.ºs 68, 69, e 70 do *Boletim geográfico* (novembro e dezembro de 1948 e janeiro de 1949). Large 8º, original brown printed wrappers. Overall in very good to fine condition. viii, 104 pp., 2 large folding maps.

\$100.00

First and Only Edition in Portuguese of *Die deutschen Kolonisten im brasilianischen Staate Espirito Santo*, which originally appeared in Munich & Leipzig, 1915.

* See Welch 4317 for the original German edition.

SPECIAL LIST 327



Item 32 (detail)

